

FDOT I-95 Corridor PD&E Studies





- I-95 Corridor Planning Study completed in September 2019
- Study corridor from SR 5/US 1 to Broward County Line
- Examined the mainline and interchanges
- Developed a preliminary design concept for corridor
- Provided framework for four (4) subsequent Project Development and Environment (PD&E) Studies





Disclaimer:

This PowerPoint presentation was prepared by the Florida Department of Transportation (FDOT) staff and has been provided as part of a public records request. Any dissemination of this presentation by anyone or entity other than FDOT staff is not official. Any questions can be sent to FDOT-D6PIO@dot.state.fl.us.

This document may not be altered.



-934}=

- NW **62** ST

-836)

I-95 North PD&E Study FM No. 414964-1





Study Limits:

I-95 from south of SR 860/Miami Gardens Drive to Broward County Line

Expected Start Date:

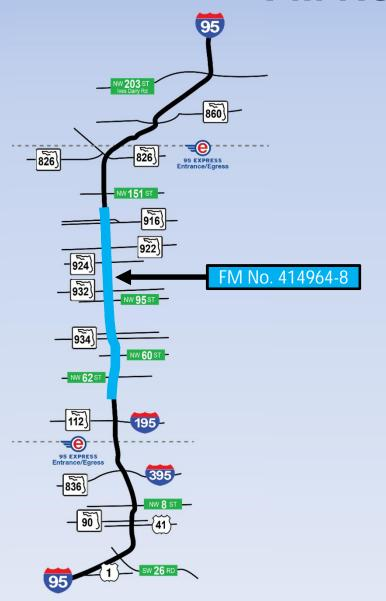
January 2021

For questions or comments, please contact:



I-95 Central PD&E Study FM No. 414964-8





Study Limits:

I-95 from south of NW 62 Street to NW 143 Street

Expected Start Date:

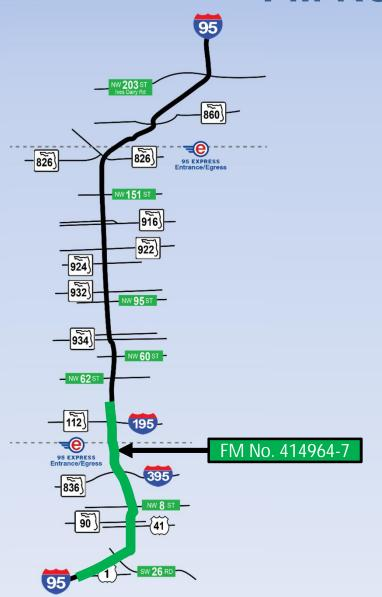
July 2021

For questions or comments, please contact:



I-95 South PD&E Study FM No. 414964-7





Study Limits:

I-95 from SR 5/US 1/South Dixie Highway to South of NW 62 Street

Study Start Date:

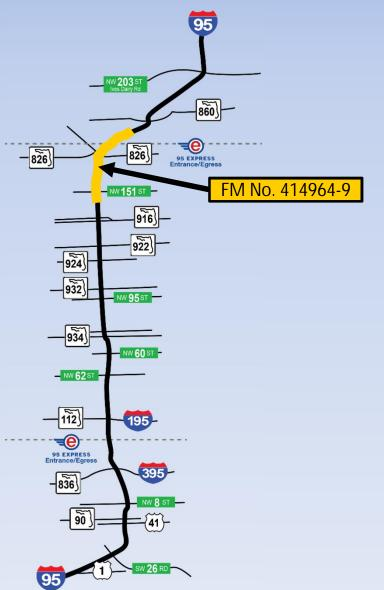
January 2022

For questions or comments, please contact:



I-95 GGI Study FM No. 414964-9





Study Limits:

I-95 from NW 143 Street to south of SR 860/Miami Gardens Drive (Golden Glades Interchange Area)

Expected Start Date:

Fiscal Year 2024

For questions or comments, please contact:





For more information on this project please visit www.fdotmiamidade.com