

Financial Management Number: 432639-6-22-01

Federal Aid Project Number: 0202-054-P

Efficient Transportation Decision Making Number: 14230

# Project Development & Environment (PD&E) Study

SR 90 (SW 8th Street and SW 7th Street)

From SR 9/SW 27th Avenue to SR 5/US-1/Brickell Avenue

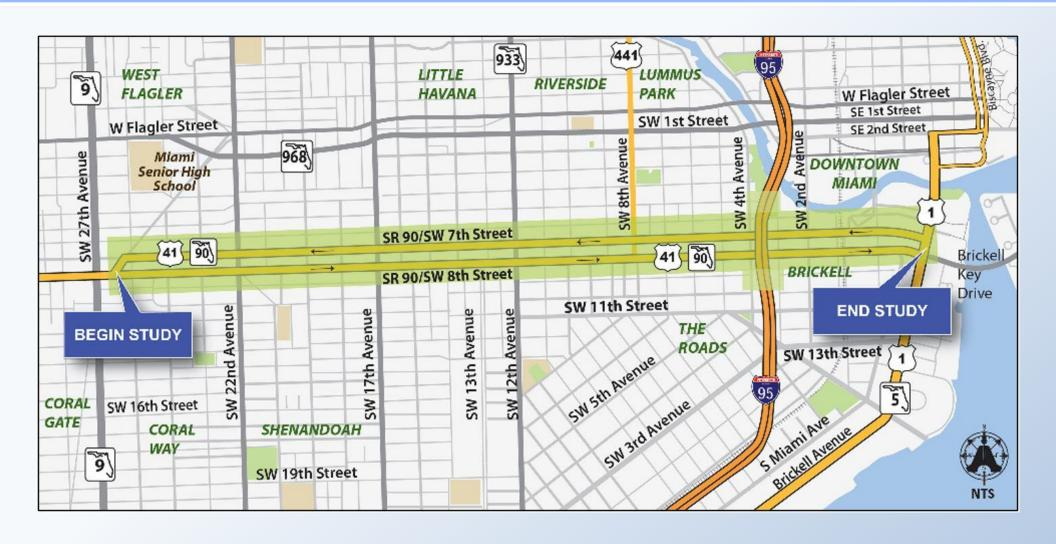


# **Presentation Outline**

- Project Description
- Project Alternatives
- Preferred Alternative
- Next Steps



# **Project Description**



From SR 9/SW 27th Avenue to SR 5/US 1/Brickell Avenue



# **Project Description**

### **STATE HISTORIC HIGHWAYS**

- SW 8th Street/Calle Ocho
   From Brickell Avenue to the Palmetto Expressway (SW 74th Avenue)
- Brickell Avenue
   From the Miami River south to SE 25th Road





# **Project Description**

### **Purpose and Need**

- Safety
  - Improve Safety: Predominant types of crashes, rear end, angle, and sideswipe



- Transportation
  - Improve traffic operations and multimodal level of service
- Social Demands and Economic Development
  - Improve access to urban central business districts




- Improve multimodal connectivity



# PD&E Study

### **STUDY COMPONENTS**

- Engineering
- Environmental
- Public Involvement









# **Project Alternatives**

### SW 8th Street and SW 7th Street Alternatives

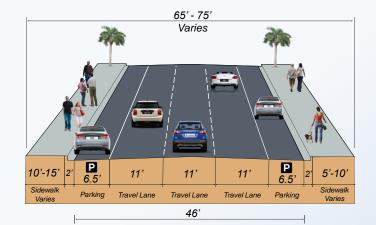
- No Build
- > Transportation Systems Management and Operations (TSM&O)
- Build Alternatives
- Alternative 1: Two Lane Two Way + Center Turn Lane Alternative
- Alternative 2: Two Lane Two Way + Transit Alternative
- Alternative 2A: Two Lane Two Way + Bicycle Alternative
- Alternative 3: Two Lane One Way + Bicycle Alternative
- Alternative 3A: Three Lane Shared Parking and Travel Lane
- Alternative 4: Three Lane One Way Alternative- Existing Flow
- Alternative 5: Three Lane One Way Alternative Reverse Flow
- Alternative 6: Three Lane- One Way on SW 8th Street + Shared Parking
  - Two Lane- One Way on SW 7th Street



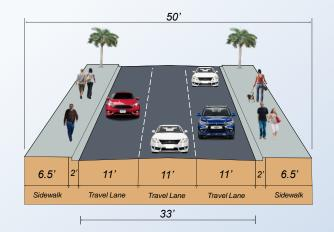
### No Build

### SW 8TH/SW 7TH STREET

#### **SW 8TH STREET**



**SW 7TH STREET** 



### NO EXPENDITURE OF FUNDS

#### **BENEFITS**

- MAINTENANCE OF TRAFFIC
- ENVIRONMENTAL

#### **CONCERNS-NO IMPROVEMENTS**

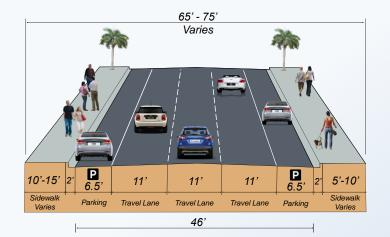
- SAFETY
- MULTIMODAL LEVEL OF SERVICE
- ACCESS IMPROVEMENTS
- COMPLETE STREETS



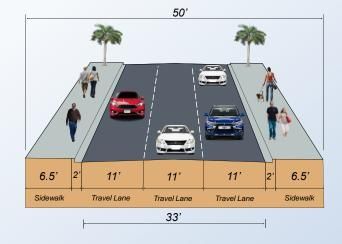
# TSM&O

# TRANSPORTATION SYSTEMS MANAGEMENT AND OPERATIONS (TSM&O) ALTERNATIVE –SW 8TH/SW 7TH STREET

**SW 8TH STREET** 



**SW 7TH STREET** 



#### **BENEFITS**

- MINOR SAFETY IMPROVEMENTS
- MULTIMODAL LEVEL OF SERVICE Improvements to Automobiles
- MAINTENANCE OF TRAFFIC
- NO ENVIRONMENTAL IMPACTS

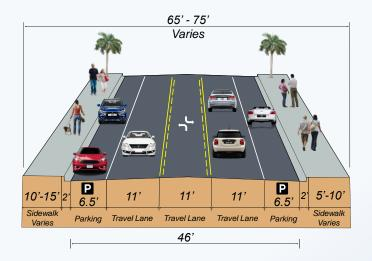
#### **CONCERNS**

• NO ACCESS IMPROVEMENTS
AT I-95

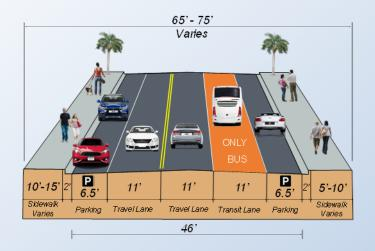


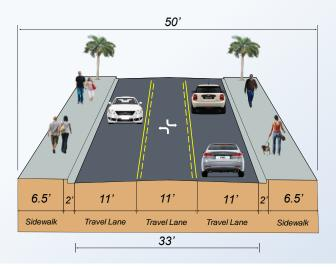
# ALTERNATIVE 1 – SW 8TH/SW 7TH STREETS TWO LANES - TWO WAY

# ALTERNATIVE 2 – SW 8TH/SW 7TH STREET TWO LANES - TWO WAY + TRANSIT

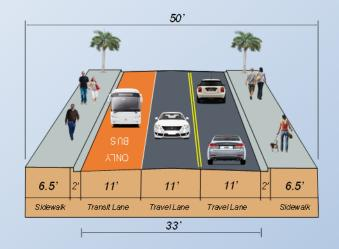


**SW 8TH STREET** 





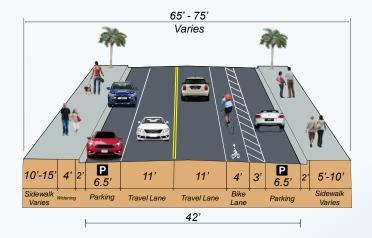
**SW 7TH STREET** 



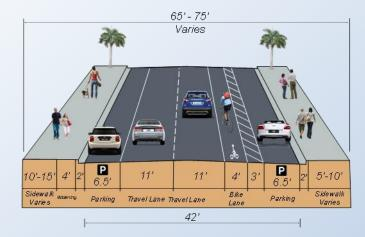


# ALTERNATIVE 2A – SW 8TH/SW 7TH STREET TWO LANES - TWO WAY + BIKES

# ALTERNATIVE 3 – SW 8TH/SW 7TH STREET TWO LANES - ONE WAY + BIKES

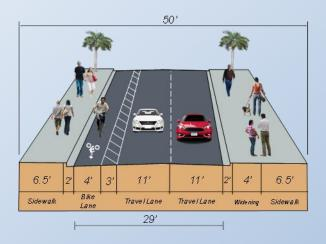


**SW 8TH STREET** 



6.5' 2' 4' 3' 11' 11' 2' 4' 6.5'
Sidewalk Bike Lane Travel Lane Widening Sidewalk
29'

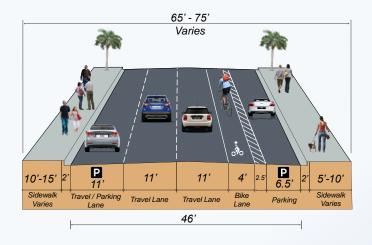
**SW 7TH STREET** 



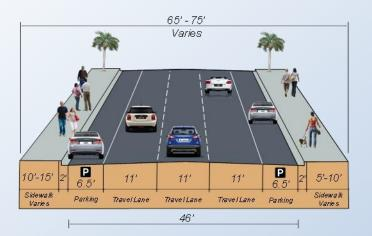


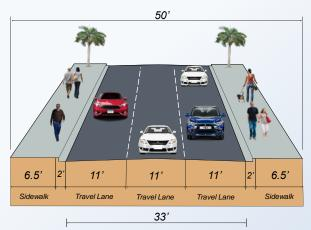
# ALTERNATIVE 3A – SW 8TH/SW 7TH STREET THREE LANES – SHARED PARKING & TRAVEL LANE

# ALTERNATIVE 4 – SW 8TH/SW 7TH STREET THREE LANES - ONE WAY

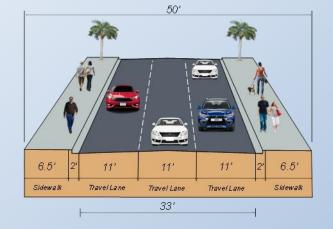


**SW 8TH STREET** 





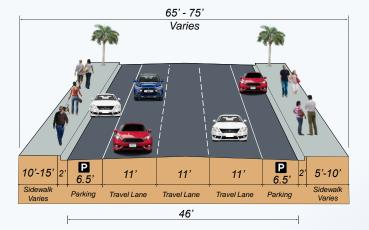
**SW 7TH STREET** 



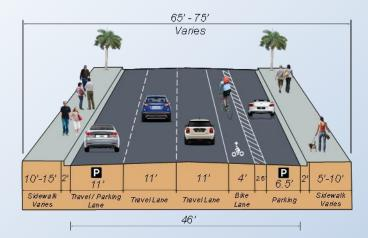


# ALTERNATIVE 5 – SW 8TH/SW 7TH STREET THREE LANES - ONE WAY – REVERSE FLOW

# ALTERNATIVE 6 SW 8TH STREET- THREE LANES - ONE WAY + SHARED PARKING SW 7TH STREET- TWO LANES - ONE WAY

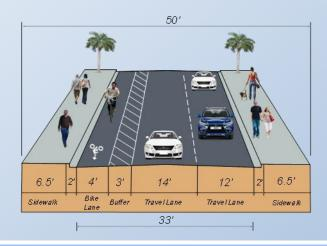


**SW 8TH STREET** 



6.5' 2' 11' 11' 11' 2' 6.5'
Sidewalk Travel Lane Travel Lane Sidewalk
33'

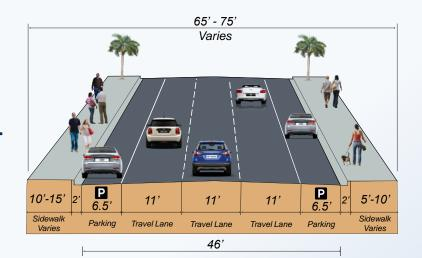
**SW 7TH STREET** 



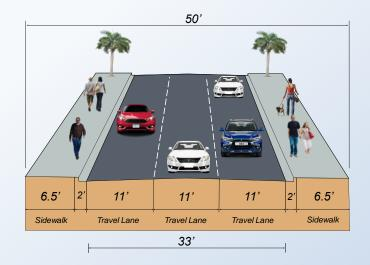


### Preferred Alternative - SW 8th & SW 7th St.

**SW 8TH STREET** 



SW 7TH STREET



# ALTERNATIVE 4 THREE LANES - ONE WAY

MAINTAINS EXISTING CONFIGURATION.

- IMPROVEMENTS AT I-95
- NO IMPACTS:

RIGHT OF WAY
MAINTENANCE OF TRAFFIC
ENVIRONMENTAL
PARKING



# **Project Alternatives**

### **I-95 Interchange Alternatives**

- > No Build
- Build Alternatives
- Alternative B-1: Elevated off-ramp at SW 8th Street
  - Elevated on-ramp at SW 7th Street
- Alternative B-2: Elevated on-ramp at SW 7th Street
- Alternative B-3: Elevated off-ramp at SW 8th Street
- Alternative B-4: Convert SW 3rd Avenue to one-way SB
- Alternative B-5: At-grade off-ramp at SW 8th Street
  - Elevated on-ramp at SW 7th Street
- Alternative B-6: At-grade off-ramp at SW 8th Street
  - Convert SW 3rd Avenue to one-way SB
- Alternative B-7: Elevated on-ramp at SW 7th Street
  - Street closure SW 4th Avenue



# Build Alternatives - I-95 Interchange

### **ALTERNATIVE B-1**







# Build Alternatives - I-95 Interchange

### **ALTERNATIVE B-3**







# Build Alternatives - I-95 Interchange

### **ALTERNATIVE B-5**







### Preferred Alternative – I-95 Interchange



- Elevated on-ramp at SW 7<sup>th</sup> Street
- Street Closure SW 4<sup>th</sup> Avenue
- Convert to 2-way- From SW 6<sup>th</sup> Street to SW 7<sup>th</sup> Street
  - SW 4th Avenue
  - SW 3<sup>rd</sup> Avenue



# **Build Alternative – I-95 Interchange**

### **ALTERNATIVE B-7**



Proposed view looking west along SW 7th Street at SW 3rd Avenue



## **Public Involvement**

- Elected Officials/Agencies/Public Kick-off Meeting August 25, 2016
- Project Advisory Group Meetings

November 17, 2016	January 12, 2017	February 16, 2017
-------------------	------------------	-------------------

August 31, 2017 July 19, 2018

Stakeholders and Elected Officials Briefings

September 12, 2016	October 11, 2016	October 13, 2017
--------------------	------------------	------------------

January 11, 2022

- The Roads Neighborhood Association Briefing June 28, 2017
- Miami Parking Authority
- City of Miami
- Miami-Dade Department of Transportation and Public Works
- Alternatives Public Workshop
   August 14, 2018
- Transportation Aesthetic Review Committee
   July 21, 2021
- Bicycle Pedestrian Advisory Committee
   September 14, 2021
- Citizen's Transportation Advisory Committee
   October 6, 2021



# **Next Steps**

Public Hearing
 PD&E, State Historic Hwy
 Access Change (SW 4<sup>th</sup> Avenue)

March 2022

Location Design Concept Acceptance

October 2022

Design Project- FM 432639-7
 Anticipated Design Begin

March 2023



# Questions

Bao-Ying Wang, P.E.
Project Manager

**Consultant Management Office** 

Florida Department of Transportation – District Six

1000 NW 111 Avenue, Room 6251

Miami, Florida 33172

Phone: 305-470-5211

Email: BaoYing.Wang@dot.state.fl.us

Vilma Croft, PE

**Project Manager** 

**HNTB Corporation** 

Phone: 305-222-1457

Email: VCroft@hntb.com

www.fdotmiamidade.com/CalleOchoStudy.com

