## We are currently experiencing technical difficulties

## Thank you for your patience. We will resume shortly

#### **WELCOME!**

# State Road (SR) 25/NW 36 Street from NW 11 Avenue to NW 10 Avenue Design Roadway Project

The meeting will begin soon

Si usted necesita traducción durante la reunión por favor comuníquese conmigo. Usted puede levantar su mano o pedir ayuda a través del chat y un miembro de nuestro equipo lo asistirá.



If you experience technical difficulties, contact
 Veronica Fernandez at 786-531-3798 or e-mail
 Veronica@iscprgroup.com so she can assist you.



# We would like to recognize any federal, state, county, or city officials who may be present.

Please select the raise hand feature on the control panel.

## **Meeting Agenda**

- Non-Discrimination Policy
- Rules of Engagement
- Meet the Project Team
- Project Information
- Project Schedule and Cost
- Project Location
- Project Scope of Work
- What to Expect During Construction
- Open Discussion



## **Non-Discrimination Policy**

The Florida Department of Transportation is required to comply with various non-discrimination laws and regulations including Title VI of the Civil Rights Act of 1964.

Public participation at this meeting is solicited without regard to race, color, national origin, age, sex, religion, disability or family status. Persons wishing to express their concerns about Title VI may do so by contacting:

District Six Title VI Coordinator
Nicholas Danu, P.E. at 305-470-5219 or in writing: FDOT, 1000 NW 111 Avenue,
Miami, FL 33172, email: Nicholas.Danu@dot.state.fl.us

State Title VI Coordinator
Stefan Kulakowski at 850-414-4702 or in writing: Equal Opportunity Office
605 Suwannee Street, MS 65,
Tallahassee, FL 32399 email: Stefan.Kulakowski@dot.state.fl.us

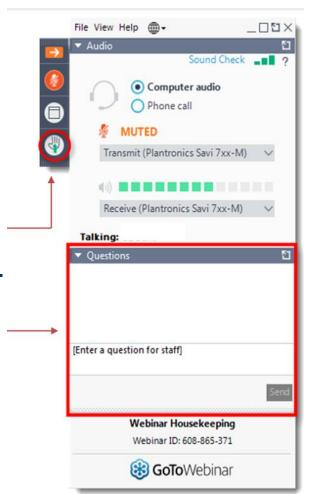
## **Rules of Engagement**

- This meeting is being recorded
- The meeting will begin with a presentation followed by comments and questions
- If you are calling in via phone, you will not be able to provide comments during the meeting. To provide comments, call **786-531-3798** or e-mail Veronica at <a href="mailto:Veronica@iscprgroup.com">Veronica@iscprgroup.com</a>.
- Tonight's presentation is available at: www.fdotmiamidade.com/design-projects/north-miami-dade/sr-25nw-36-st-from-nw-11-ave-to-nw-10-ave-1.html



### Rules of Engagement

- During the Open Discussion, in-person attendees will be called on first. A staff member will advise when to state your question.
- Virtual attendees will remain muted except for the Open Discussion session. To participate:
  - Use the "Raise Hand" button on your
     GoToWebinar panel and you will be unmuted.
  - Submit comments or questions via the "Question" box.
- All attendees will have three minutes to participate.





## Scan the QR code to download the presentation



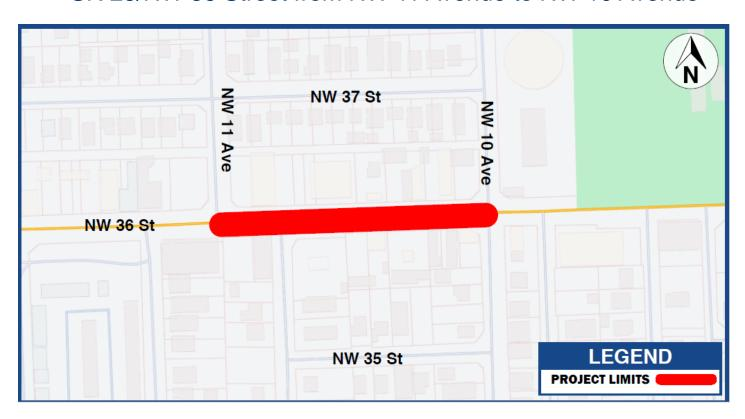
## **Project Team**

- FDOT Project Manager: Paola Martinez, P.E.
- Consultant Project Engineer: Alejandro Uribe, P.E.
- Community Outreach Specialist: Rodolfo Roman



#### **Project Location Map**

SR 25/NW 36 Street from NW 11 Avenue to NW 10 Avenue





## **Project Information**

#### **Purpose and Need:**

The purpose of the project is to enhance traffic safety.

Municipalities in the area: City of Miami





#### **Project Schedule and Cost**

Milestone	Date
Production	12/11/2023
Construction Estimated Start date	Spring 2025
Construction Estimated Duration	Six months
Construction Estimated End date	Summer 2025
Total Estimated Construction Cost	\$450,000



- The project is currently in the design phase
- Work with municipalities to review plans
- Receive feedback from the public

### **Project Scope**

- Providing a new midblock crossing by adding a High Intensity Activated Crosswalk Beacon (HAWK)
- Restricting the southbound movement at NW 11 Avenue (north-leg) to right-turn only
- Widening the sidewalk for pedestrian crossing and upgrading curb ramps
- Reconstructing the existing bus stop on the northeast corner of SR 25 and NW 11 Avenue
- Repaving and restriping the road
- Reconstructing driveways within the new sidewalk areas
- Improving pedestrian signage and lighting

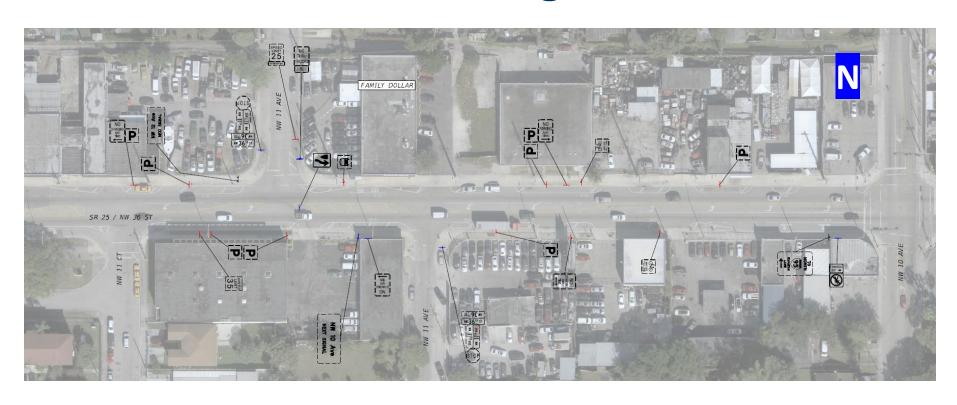


## High Intensity Activated Crosswalk (HAWK)

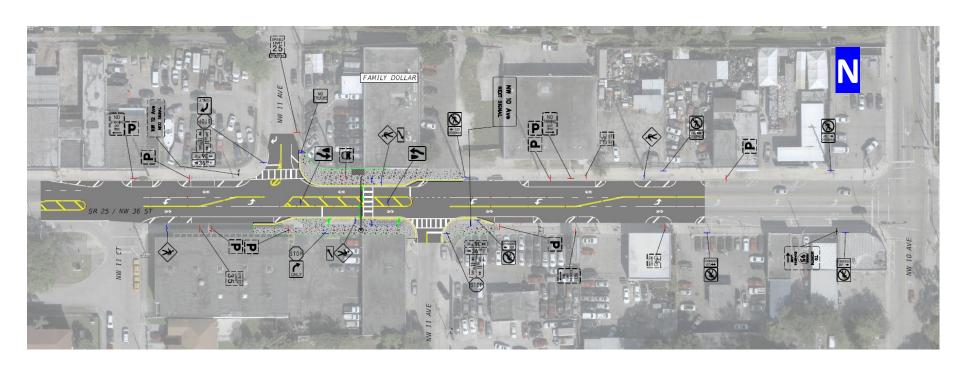


New Pedestrian Safety Signals - YouTube

#### **Existing**



#### **Proposed**





## What to Expect During Construction



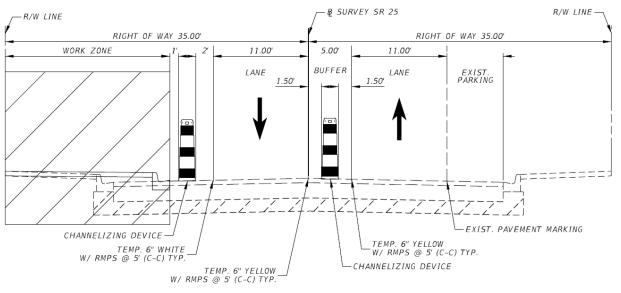
#### **Maintenance of Traffic (MOT):**

- Lane closures shall occur only during non-peak hours or on non-event days/weekends
- At least one travel lane in each direction will remain open at all times

#### Non-peak hours are:

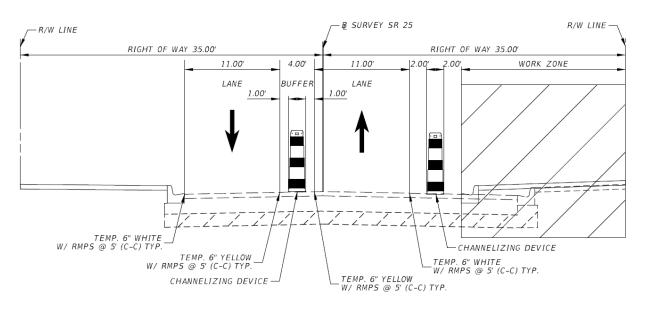
- 8 p.m. to 6 a.m. Sunday through Thursday nights
- 11 p.m. to 7 a.m. Friday and Saturday nights

#### Phase I



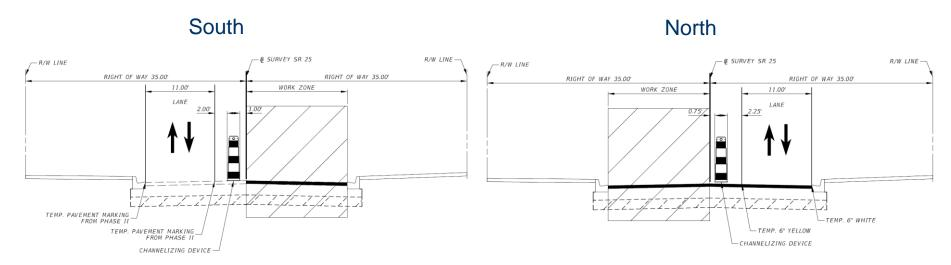
- Sidewalk closures along the north side of the road.
- Construct proposed curb and gutter, bulb-outs, sidewalk, signalization, and lighting features on the north side of the road

#### Phase II



- Sidewalk closures along the south side of the road.
- Construct proposed curb and gutter, bulb-outs, sidewalk, signalization, and lighting features
  on the south side of the road
- Install pedestrian hybrid beacon

#### Phase III



Repaving and restriping of the road using lane closures during off-peak hours



## What to Expect During Construction



#### **Posted Speed:**

Existing 35 miles per hour speed limits will be maintained during construction



#### **Dust:**

The contractor will be required to water and sweep in order to minimize construction-related dust



## What to Expect During Construction



#### Noise:

Some noise should be expected during allowable construction time



#### **Access:**

Access to businesses and residences will be maintained at all times

### **Open Discussion**

- In-person attendees please form a line
- Virtual attendees:
  - Submit your comments in the "Questions" box
  - If you would like to speak, please use the "Raise Hand" button on your GoToWebinar panel and you will be unmuted
- All participants will have three minutes to provide comments/questions.
   Please clearly state your name and address
- Staff will be available to answer questions in the order they are received and as time permits. If your question is not responded to during the event, a response will be provided in writing afterwards



#### **CONTACT**

## Community Outreach Specialist Rodolfo Roman



305-470-5477



Rodolfo.Roman@dot.state.fl.us



www.fdotmiamidade.com

#### **Download tonight's presentation at:**

<u>www.fdotmiamidade.com/design-projects/north-miami-dade/sr-25nw-36-st-from-nw-11-ave-to-nw-10-ave-1.html</u>

Please take our exit survey!



## Scan QR code to download the presentation



State Road (SR) 25/NW 36 Street From NW 11 Avenue to NW 10 Avenue FIN: 449361-1-52-01

