### **WELCOME!**

# State Road (SR) 90/US 41/SW 8 St at SW 109 Ave Pedestrian Bridge Project Public Meeting #2

Tuesday, February 28, 2023

The meeting will begin soon



 Si usted necesita traducción durante la reunión por favor comuníquese conmigo. Usted puede levantar su mano o pedir ayuda a través del chat y un miembro de nuestro equipo lo asistirá.



 We would like to recognize any federal, state or city officials who may be present.

# **Meeting Agenda**

- Rules of Engagement
- Meet the Project Team
- Non-Discrimination Policy
- Project Information
- Project Location
- Project Schedule and Cost
- Project Scope of Work
- What to Expect During Construction
- Questions and Answers

# **Rules of Engagement**

- This meeting is being recorded
- The meeting will begin with a presentation followed by comments and questions
- If you are calling in via phone, you will not be able to provide comments during the meeting. To provide comments after the meeting, call 305-216-3617 or email <a href="mailto:Sergies.Duarte@dot.state.fl.us">Sergies.Duarte@dot.state.fl.us</a>
- Tonight's presentation is available at: <a href="https://bit.ly/SW8StPedBridge">https://bit.ly/SW8StPedBridge</a>



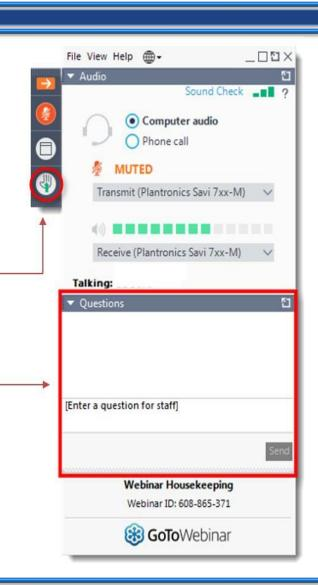
# Scan the QR code to download the presentation.





# **Rules of Engagement**

- During the Questions and Answers Session, inperson attendees will be called on first. A staff member will advise when to state your question.
- Virtual attendees will remain muted throughout the presentation except for the Questions and Answers Session. To provide a comment:
  - Use the "Raise Hand" button on your GoTo Webinar panel and you will be unmuted.
  - Submit Comments via the "Questions" Box.





If you experience technical difficulties, contact
 Jeff Baquedano at 786-510-6113 or email
 Jeff.Baquedano@QCAusa.com so he can assist you.



# **Project Team**

FDOT Project Manager: Humberto Gomez, P.E.

Consultant Design Project Manager: Kathy Lajo, P.E.

Design Team Representative: Daniel Raymat, P.E.

Community Outreach Specialist: Sergies Duarte



# **Non-Discrimination Policy**

The Florida Department of Transportation is required to comply with various nondiscrimination laws and regulations including Title VI of the Civil Rights Act of 1964.

Public participation at this meeting is solicited without regard to race, color, national origin, age, sex, religion, disability or family status. Persons wishing to express their concerns about Title VI may do so by contacting:

District Six Title VI Coordinator
Nicholas Danu, P.E. at 305-470-5219 or in writing: FDOT, 1000 NW 111 Avenue,
Miami, FL 33172, email: Nicholas.Danu@dot.state.fl.us

State Title VI Coordinator
Stefan Kulakowski at 850-414-4742 or in writing: Equal Opportunity Office
605 Suwannee Street, MS 65,
Tallahassee, FL 32399, email: Stefan.Kulakowski@dot.state.fl.us

### **Project Information**

### **Purpose and Need:**

Improve safety by constructing a pedestrian bridge over SR 90/US 41/SW 8
 Street and the C-4 Canal, west of SW 109 Avenue, that provides a safe connection between the City of Sweetwater and Florida International University

#### **Roles:**

- FDOT will manage the design and construction of the bridge according to FDOT and Federal Guidelines
- FIU will own, maintain and operate the bridge

### **Project Partners:**

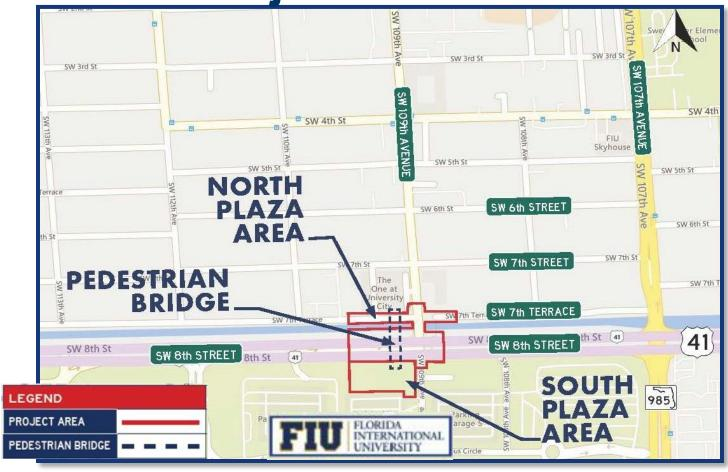








**Project Location** 



# **Project Information**

### Main factors considered:

- Safety
- Site constraints
- Constructability
- Budget
- Aesthetics

# **Project Information**

### **Funding Type:**

- Local funding (FIU)
- Federal funding (Grant and other federal funding)
- State funding



# **Project Schedule and Cost**

Milestone	Date
Production	2/10/2023
Letting Date	5/24/2023
Construction Start	Early 2024
Construction Duration	About two years
Construction End	Spring 2026
Construction Budget	\$18.2 million



### **Project Overview**

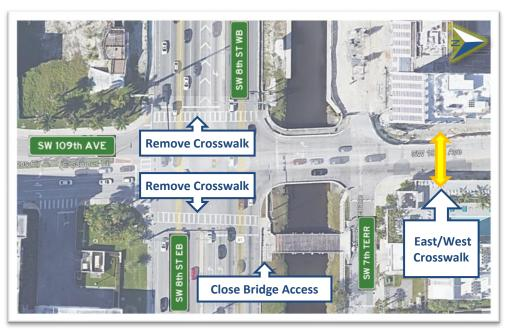


# **Project Scope**

- Installing a pedestrian bridge over SW 8 Street and the C-4 Canal, west of SW 109 Avenue
- Providing pedestrian plazas with elevators and stairs at the north and south landings
- Additional features include, but are not limited to, USB charging stations, wi-fi connections and security cameras
- Upgrading pedestrian signals, signs and curb ramps

# **Project Scope**

- Eliminating north-south crosswalks at the SW 8 Street and SW 109
   Avenue intersection
- Closing existing historical bridge over C-4 Canal
- Installing a signalized east/west crosswalk along SW 109 Avenue, north of SW 7 Terrace
- Demolishing remaining portions of existing structure in conflict with proposed improvements





### Pedestrian Bridge and Plazas Rendering



**ELEVATION VIEW (LOOKING NORTHWEST)** 



### Pedestrian Bridge and Plazas Rendering



**ELEVATION VIEW (LOOKING EAST)** 



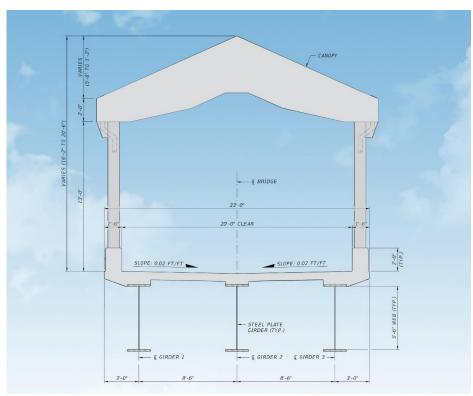
### Pedestrian Bridge and Plazas Rendering

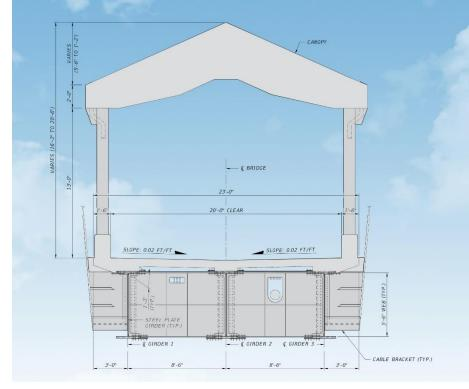


**ELEVATION VIEW (LOOKING EAST)** 



### **Pedestrian Bridge**





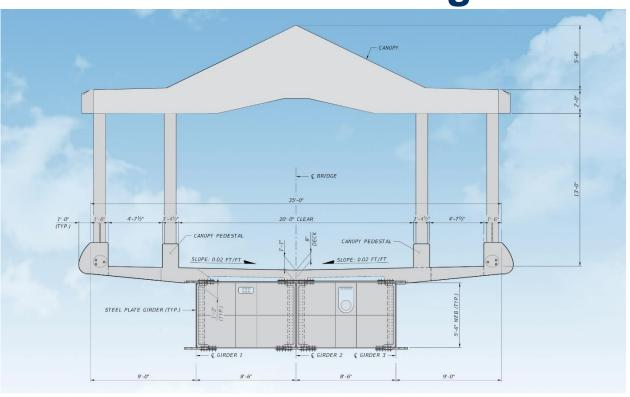
**Typical Section 1** 

**Typical Section 2** 

(at cable stayed brackets)



### **Pedestrian Bridge**



**Typical Section 3** 

(Over Canal Area)



### **Pedestrian Bridge and Plazas**

### **Pedestrian Bridge**

- Two-span continuous steel beam, cable-stayed bridge structure
- Bridge supports include single column piers at each end with an intermediate support consisting of dual pylons
- Cable stays to enhance aesthetics and provide additional support
- An overhead canopy to provide coverage
- Plazas at each end will include elevator and stairs to access the bridge



### **Maintenance of Traffic (MOT):**



- Roadway lane closures and detours will be established during any overhead work, construction at Pylon 2, and as necessary to ensure safety during construction
- Closures and detours will be scheduled during non-peak hours or on non-event days/weekends
- Pedestrian detours will be established with clear signage

### Non-peak hours are:

Lane Closures
 10 p.m. to 5:30 a.m. Sunday thru Thursday
 11 p.m. to 6 a.m. Friday and Saturday



### Speed:

 Existing speed limits for SW 109 Ave (30 mph) and SW 8 St (45 mph) will be maintained throughout construction



### **Dust:**

 The contractor will be required to water and sweep in order to minimize construction-related dust





### Noise:

Some noise should be expected during allowable construction time



### **Access:**


Access to businesses and residences will be maintained



### Phase 1

- Remove existing intermediate support
- Install new foundations at Pylon 2

- Nighttime operations
- Close westbound SW 8 St and detour traffic
- Eastbound SW 8 St remains in existing configuration



### Phase 2

- Construct bridge Pylon 2 bottom portion
- Construct Piers 1 & 3 at North & South Plazas


- Configuration during these activities will be the same as Phase 1
  - Nighttime operations
  - Close westbound SW 8 St and detour traffic
  - Eastbound SW 8 St remains in existing configuration



### Phase 3

Erect beams over the canal

- Nighttime operations
- Close westbound SW 8 St and SW 109 Ave and detour traffic
- Close eastbound SW 8 St left turn lane to SW 109 Ave
- Eastbound SW 8 St through lanes will remain open






### Phase 4

 Erect beams over SW 8 St

- Nighttime operations
- Full closure of SW 8 St and detour traffic





### Phase 5

- Pour concrete deck at night
- Erect pylon steel core

- Nighttime operations
- Full closure of SW 8 St and detour traffic






### Phase 6

- Construct railings and canopy
- Install bridge cable stays

#### **Maintenance of Traffic**

- Nighttime operations
- Full closure of SW 8 St and detour traffic

Minor overhead work for lighting, conduits and utilities will be performed using lane closures.





**SW 8 St Detour** 



### **Questions and Answers**

- Please submit your comments in the question box
- After addressing comments in the question box, we will open the microphones
- If you would like to speak, please press the raise your hand button.
   Participants will have three minutes to provide comments and questions to allow others to speak
- Staff will be available to answer questions in the order they are received and as time permits. If your question is not responded to during the event, a response will be provided in writing following the meeting



### **CONTACT**

# Community Outreach Specialist Sergies Duarte



305-216-3617



Sergies.Duarte@dot.state.fl.us



https://bit.ly/SW8StPedBridge

Please take our exit survey!



# Scan QR code to download the presentation.



SR 90/US 41/SW 8 St at SW 109 Ave Pedestrian Bridge FIN: 447046-1-52-01

